7 July 2021



# FOLLOW-UP ASSAY RESULTS EXTEND HERCULES MINERALISATION

# **KEY POINTS**

- Assay results announced from the first two reverse circulation ("RC") holes drilled in the current 26-hole follow-up program at the Hercules prospect
- Mineralisation extended approximately 60m down-dip in drill hole TNRC0231:
  - 4m @ 2.05g/t Au from 226m, including 1m @ 7.26g/t Au from 228m
- Two parallel lodes intersected in TNRC023, continuing the multiple lode zone at depth
- Eight of the twelve planned RC holes completed
- Diamond drilling program expanded to 14 holes, targeting strike and depth extensions
- Diamond drilling expected to commence in the coming days

Gold and base metals explorer Carawine Resources Limited ("Carawine" or "the Company") (ASX:CWX) is pleased to announce assay results from the first two RC holes completed in the current 26-hole follow-up drilling program at the Hercules gold prospect have successfully extended mineralisation by approximately 60m.

Hercules is an advanced gold prospect within Carawine's Thunderstruck Joint Venture ("Thunderstruck JV", Carawine 90% interest), which forms part of the Company's large Tropicana North Project located in the north-eastern goldfields of Western Australia (Figure 6).

Earlier this year Carawine completed its first drilling campaign at Hercules, returning multiple record high-grade gold intersections including up to 6m @ 26.6g/t Au (TNRC020), confirming it as a significant gold discovery (Figure 1) (refer ASX announcements 24 February and 3 March 2021).

The current 26-hole follow-up drilling program at Hercules has been designed to test mineralisation over more than 400m of strike length to approximately 200m down-dip. The results announced today are from drill holes TNRC022 and TNRC023, both targeting the Hercules mineralisation at approximately 200m below surface.

Commenting on the progress of the drill program at Hercules, Carawine Managing Director David Boyd said:

"The results reported today are from the first two drill holes of an expanded 26-hole program, so it is very much early-days for this drilling campaign. Regardless, these results have extended mineralisation by about 60m down-dip, including extending the multiple lode zone we discovered earlier this year."

"As the program continues and more results are received, we expect a more complete understanding of the extent and overall grade of Hercules to emerge. We are particularly looking forward to our first diamond core from the prospect, which will provide us with important structural, geological and grade information."

"The Company also expects drilling progress to improve, particularly because we will have two drill rigs spinning on site, and we look forward to providing further updates on the program over the coming weeks."

¹ reported intervals >0.3g/t Au including >1g/t Au; 1m min. width, 2m max. internal waste; downhole widths; refer Figures 1 to 4, Table 1, and Appendix 1 for details.





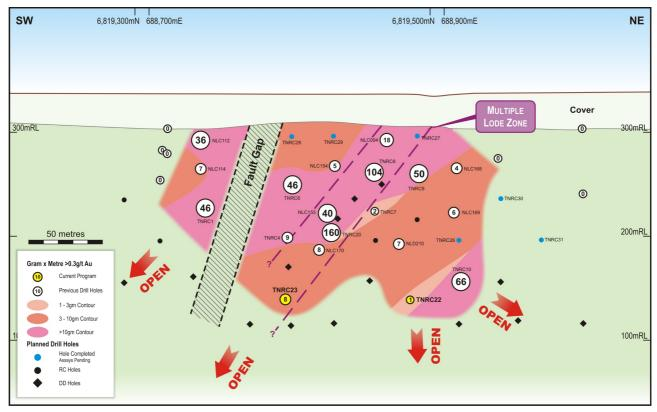


Figure 1: Hercules prospect long projection along the main mineralised zone, showing gram-metre gold intervals (interval grade (g/t Au) x width (m)).

The reported assays from TNRC022 and TNRC023 (Figures 1 to 4) are the first of the 26-hole program, designed to follow up the exceptional high-grade results returned from Carawine's initial round of drilling completed in January 2021 (refer to announcements dated 24 February 2021 and 3 March 2021).

The current program is focussed on defining and extending gold mineralisation associated with the mineralised structures and the multiple lodes intersected in drilling to date.

Significant intervals reported from the two holes are as follows:

- 3m @ 2.10g/t Au from 216m (0.3g/t Au cut-off) (TNRC023) including 2m @ 2.78g/t Au from 217m (1g/t Au cut-off), and;
- 4m @ 2.05g/t Au from 226m (0.3g/t Au cut-off) (TNRC023) including 1m @ 7.26g/t Au from 228m (1g/t Au cut-off)
- 1m @ 0.6g/t Au from 232m (0.3g/t Au cut-off) (TNRCO22) (downhole widths; refer Figures 1 to 4; Table 1 and Appendix 1 for details)

The intervals in TNRC023 are similar to the two parallel lodes intersected approximately 60m up-dip in drill hole TNRC004 and demonstrate the main targeted mineralised zone and structure continues at depth and remains open (Figure 2). Additional holes have been planned to test the multiple lode zone on this section (Figures 1 & 2).

TNRC022 intersected a weakly mineralised shear zone approximately 120m below the 5m @ 10.0g/t Au from 86m interval (above 0.3g/t Au cut-off) in drill hole TNRC009 on the same section (Figure 3) (refer to ASX announcement dated 24 February 2021). Small patches of low gold grade have been intersected elsewhere within the Hercules mineralised structure (e.g. TNRC007), therefore despite the low gold grade in TNRC022 the mineralised zone is interpreted to continue, and remain open at depth in this area (Figures 1 & 3).





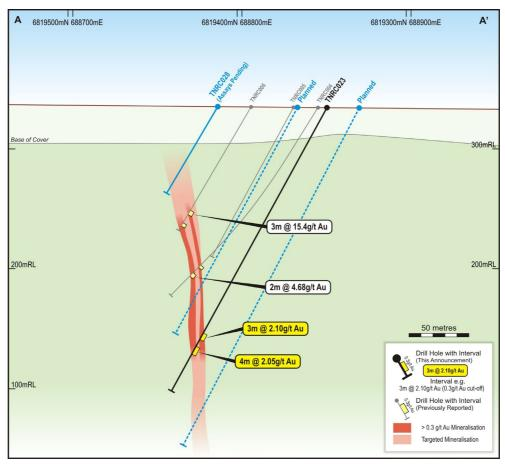


Figure 2: Hercules prospect cross-section A-A', TNRC023.

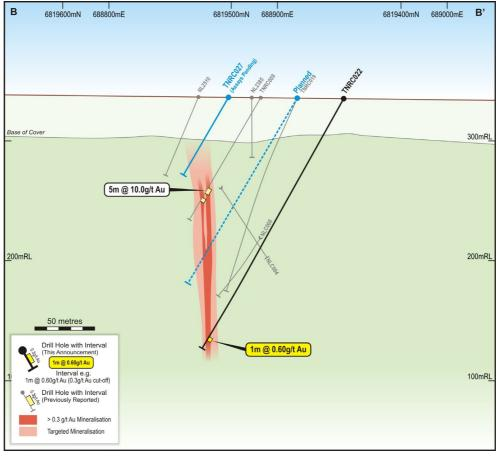


Figure 3: Hercules prospect cross-section B-B', TNRC022.

Page | 3 www.carawine.com.au

7 July 2021



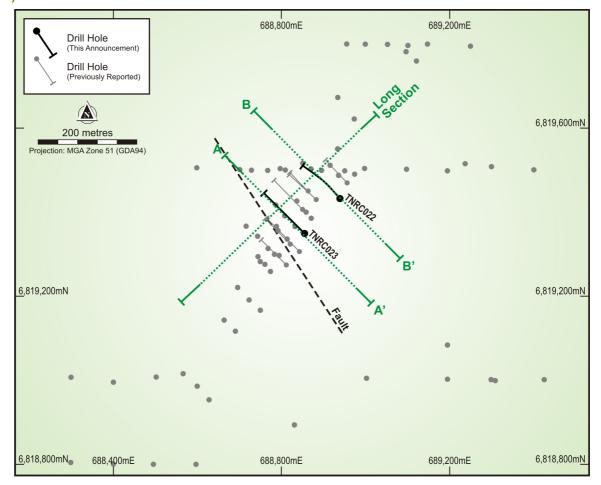


Figure 4: Hercules prospect collar and drill trace plan.

The upper mineralised intercept in TNRC023 is associated with a silica-sericite-chlorite altered intermediate schist with ~15% pyritic quartz veins. The lower intercept is associated with silica-altered felsic granulite with biotite alteration and minor pyrite. The interval in TNRC022 is associated with chlorite-altered, foliated potassium feldspar-rich and minor quartz (felsic to intermediate) unit. This geology is consistent with the mineralised zone intersected in previously drilled holes, confirming the mineralisation and host structure continues in the reported drill holes.

#### Program Update

To date eight RC holes of the current 26-hole program have been completed to targeted depths, with a further four RC and 14 diamond drill holes planned (Figure 1, Table 1). Samples from four completed RC holes (TNRC026 to TNRC029) are currently in the assay laboratory with results expected from late July to early August. The progress of the RC component of the program has been slower than expected, due to a combination of rig breakdowns and personnel shortages. The Company is confident that these issues have been resolved and looks forward to a period of improved drilling productivity in the weeks ahead.

A diamond drill rig has been secured and is expected to be on-site and drilling within the next seven days. The diamond drill program has been expanded from five to 14 holes to provide additional structural and geological information, especially in the deeper targeted areas of mineralisation (Figure 1).

#### Regional Targeting

Immediately following completion of the RC drilling component at Hercules, the RC rig is planned to move to test a number of regional targets including at the Big Freeze – Atlantis trend, defined after the Company's first regional air core drilling program completed in December 2020. The regional program includes drilling around anomalous intervals including 2m @ and 2.28g/t Au from 46m in drill hole



### 7 July 2021

TNAC0048 and 2m @ 3.41g/t Au from 110m in drill hole NLC140, within the >300ppb Au drill hole anomaly at Big Freeze. A historic gold anomaly north of Hercules around the 3m @ 1.48g/t Au from 90m interval in drill hole NLC153 is also planned to be drill-tested (Figure 5) (refer ASX announcements 3 September 2020 and 15 April 2021). Currently eight RC holes are planned for the program, totalling approximately 1,300m.

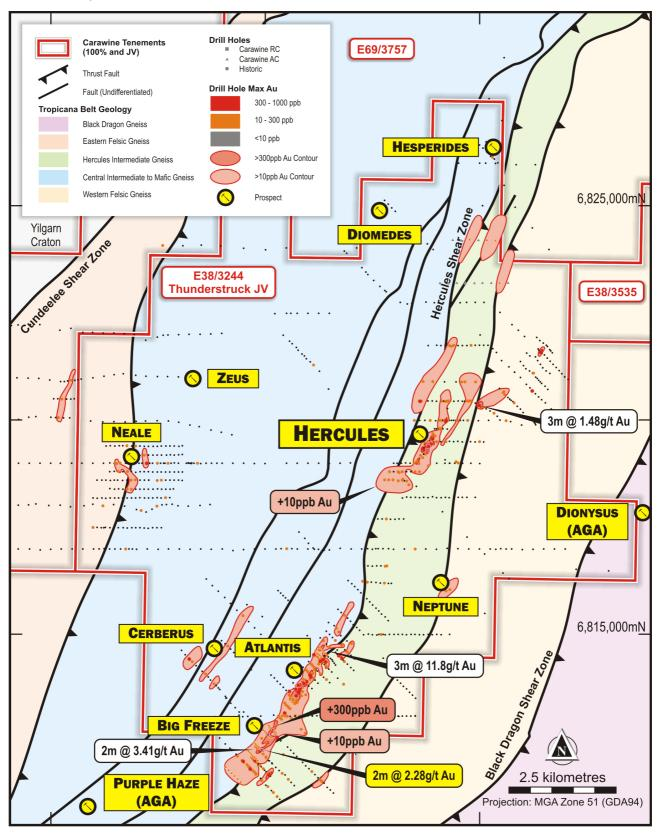


Figure 5: Neale tenement (E38/3244) with prospect locations and drill hole locations.





#### About Tropicana North

Carawine's Tropicana North Project covers 80km strike of the Tropicana Belt, containing strike extensions of the same and similar rock units and structures to those hosting the large Tropicana Gold Project (operated by AngloGold Ashanti Australia Ltd ("AGA") & Regis Resources Ltd ("Regis")²). Several early stage to advanced gold prospects have been identified within the Project, providing Carawine with a large pipeline of high-quality exploration targets on which to focus its exploration activities.

The project comprises two granted exploration licences ("Neale" and "Don King") managed by Carawine in the Thunderstruck JV, a joint venture between Carawine (90% interest) and Thunderstruck Investments Pty Ltd (10% interest); and 11 exploration licence applications held 100% by Carawine (Figure 6). Combined, these cover an area of more than 1,800km², making Carawine the second-largest tenement holder in the region behind AGA.

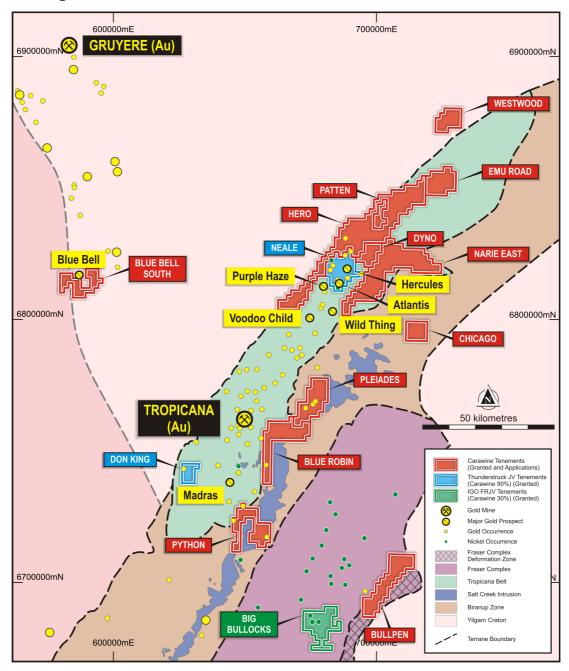


Figure 6: Tropicana North project geology, tenements, and prospects.

<sup>&</sup>lt;sup>2</sup> On 31 May 2021 Regis announced completion of the acquisition of a 30% interest in the Tropicana Gold Project from IGO Limited for a cash consideration of A\$903 million (refer Regis' ASX announcement 31 May 2021; ASX:RRL).





This announcement was authorised for release by the Company's Board of Directors.

#### **ENDS**

For further information please contact: David Boyd

Managing Director Tel: +61 8 9209 2703 info@carawine.com.au Media: Russell Quinn Citadel-MAGNUS Tel: +61 403 322 097

rquinn@citadelmagnus.com

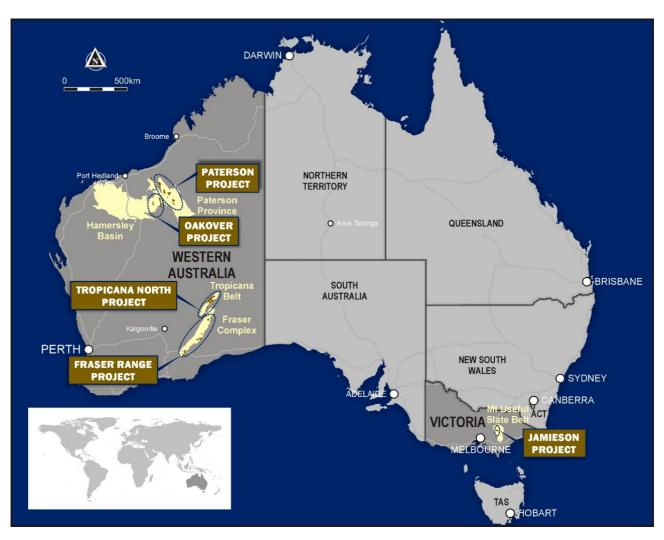


Figure 7: Carawine's project locations.





#### **COMPLIANCE STATEMENTS**

#### REPORTING OF EXPLORATION RESULTS AND PREVIOUSLY REPORTED INFORMATION

The information in this announcement that relates to Exploration Results is based on information compiled by Mr Michael Cawood, a Competent Person who is a Member of the Australasian Institute of Mining and Metallurgy (AusIMM). Mr Cawood holds securities in and is a full-time employee of Carawine Resources Ltd and has sufficient experience that is relevant to the style of mineralisation and type of deposit under consideration and to the activities being undertaken to qualify as a Competent Person as defined in the 2012 Edition of the 'Australasian Code for Reporting of Exploration Results, Mineral Resources and Ore Reserves' (the "JORC Code (2012)"). Mr Cawood consents to the inclusion in this announcement of the matters based on his information in the form and context in which it appears.

This announcement includes information that relates to Exploration Results prepared and first disclosed under the JORC Code (2012) and extracted from the Company's previous ASX announcements (with the Competent Person for the relevant original market announcement indicated in brackets), as follows:

- Tropicana North: "New Regionally Significant "Big Freeze" Gold Prospect Defined at Tropicana North" 15
   April 2021 (M Cawood)
- Tropicana North: "Outstanding Results Continue With Latest High-grade Intersections at Hercules" 3 March 2021 (M Cawood)
- Tropicana North: "Multiple High-Grade Intersections Confirm Exciting New Gold Discovery at Hercules" 24
   February 2021 (M Cawood)
- Tropicana North: "Carawine Acquires New Gold Project in Western Australia" 3 September 2020 (M Cawood)

Copies of these announcements are available from the ASX Announcements page of the Company's website: <a href="https://www.carawine.com.au">www.carawine.com.au</a>

The Company confirms that it is not aware of any new information or data that materially affects the information included in the relevant market announcement. Where the information relates to Exploration Results the Company confirms that the form and context in which the competent person's findings are presented have not been materially modified from the relevant original market announcement.

## FORWARD LOOKING AND CAUTIONARY STATEMENTS

Some statements in this announcement regarding estimates or future events are forward-looking statements. They include indications of, and guidance on, future earnings, cash flow, costs and financial performance. Forward-looking statements include, but are not limited to, statements preceded by words such as "planned", "expected", "projected", "estimated", "may", "scheduled", "intends", "anticipates", "believes", "potential", "predict", "foresee", "proposed", "aim", "target", "opportunity", "could", "nominal", "conceptual" and similar expressions. Forward-looking statements, opinions and estimates included in this report are based on assumptions and contingencies which are subject to change without notice, as are statements about market and industry trends, which are based on interpretations of current market conditions. Forward-looking statements are provided as a general guide only and should not be relied on as a guarantee of future performance. Forward-looking statements may be affected by a range of variables that could cause actual results to differ from estimated results and may cause the Company's actual performance and financial results in future periods to materially differ from any projections of future performance or results expressed or implied by such forward-looking statements. So, there can be no assurance that actual outcomes will not materially differ from these forward-looking statements.





#### **ABOUT CARAWINE RESOURCES**

Carawine Resources Limited is an exploration company whose primary focus is to explore for and develop economic gold, copper and base metal deposits within Australia. The Company has five projects, each targeting high-grade deposits in active and well-established mineral provinces throughout Australia.

#### **TROPICANA NORTH PROJECT (Au)**

Carawine's Tropicana North Project comprises three granted exploration licences and ten exploration licence applications over an area of 1,800km² in the Tropicana region of Western Australia. Two of the granted exploration licences ("Neale" and "Don King") are the subject of a joint venture between Carawine (90%) and Thunderstruck Investments Pty Ltd (10%; "Thunderstruck"), with Carawine to free-carry Thunderstruck to the completion of a BFS after which Thunderstruck may elect to contribute to further expenditure or dilute. The remaining tenements are held 100% by Carawine.

#### **JAMIESON PROJECT (Au-Cu, Zn-Au-Ag)**

The Jamieson Project is located near the township of Jamieson in the northeastern Victorian Goldfields and comprises granted exploration licences EL5523 and EL6622, covering an area of about 120 km² and containing the Hill 800 gold-copper and Rhyolite Creek copper-gold and zinc-gold-silver prospects within Cambrian-aged felsic to intermediate volcanics. Carawine is testing the strike and dip extents of the Hill 800 mineralisation which are currently open and is searching the region for a potential copper-gold porphyry source to the Hill 800 mineralisation.

#### PATERSON PROJECT (Au-Cu, Cu-Co)

The Paterson Project, situated in the Paterson Province at the eastern edge of the Pilbara Craton, is dominated by Proterozoic age rocks of the Rudall Metamorphic Complex and the overlying Yeneena Supergroup. The Paterson area is host to the Telfer Au-Cu deposit, and the Nifty and Maroochydore stratabound Cu-(Co) deposits. The Paterson Project comprises ten granted exploration licences and three active exploration licence applications (two subject to ballot) over an area of about 1,500km² across ten tenement groups in the Paterson. These are named Red Dog, Baton (West Paterson JV tenements); Lamil Hills, Trotman South, Sunday and Eider (Coolbro JV tenements), and; Cable, Puffer, Magnus and Three Iron (no earn-in/JV agreements).

Carawine has a farm-in and joint venture agreement with Rio Tinto Exploration Pty Ltd ("RTX"), a wholly owned subsidiary of Rio Tinto Limited ("Rio Tinto") (ASX:RIO), whereby RTX has the right to earn up to an 80% interest in the Baton and Red Dog tenements by spending \$5.5 million in six years from November 2019 to earn a 70% interest and then sole funding to a prescribed milestone (the "West Paterson JV"). Carawine also has a farm-in and joint venture agreement with FMG Resources Pty Ltd, a wholly owned subsidiary of Fortescue Metals Group Ltd ("Fortescue") (ASX:FMG), whereby Fortescue has the right to earn up to a 75% interest in the Lamil Hills, Trotman South, Sunday and Eider tenements by spending \$6.1 million in seven years from November 2019 (the "Coolbro JV"). The Company retains full rights on its remaining Paterson tenements.

#### FRASER RANGE PROJECT (Ni-Cu-Co)

The Fraser Range Project includes six granted exploration licences in five areas: Red Bull, Bindii, Big Bullocks, Aries (previously referred to as "Similkameen") and Big Bang, three exploration licence applications Willow, Bullpen and Shackleton, and six exploration licence applications subject to ballot, in the Fraser Range region of Western Australia. The Project is considered prospective for magmatic nickel-sulphide deposits such as that at the Nova nickel-copper-cobalt operation. Carawine has a joint venture with IGO Limited ("IGO") (ASX:IGO) over five granted tenements at Red Bull, Bindii, Big Bullocks, and Aries (the Fraser Range Joint Venture). IGO currently holds a 70% interest in these tenements and can earn up to a further ~6% interest by 30 June 2022 (depending on actual exploration expenditure up to ~\$1.3 million). The remaining tenements are held 100% by Carawine.

#### OAKOVER PROJECT (Mn, Cu, Fe, Co)

Located in the East Pilbara region of Western Australia, the Oakover Project comprises eight granted exploration licences and two exploration licence applications with a total area of about 900km², held 100% by the Company. Carawine has a farm-in and joint venture agreement with Black Canyon Ltd ("Black Canyon") (ASX:BCA) who has the right to earn up to a 75% interest in eight granted Oakover Project tenements by spending \$4 million in five years from May 2021. The Oakover Project is considered prospective for manganese, copper and iron.

ASX Code: CWX Market Capitalisation (at \$0.23/share): A\$25 million

Issued shares: 109 million Cash (at 31 Mar 2021): A\$4.9 million



# 7 July 2021

### Table 1. Tropicana North Project, Hercules Prospect drill hole assay results

Significant intervals defined using >=0.3g/t Au, >=1m downhole width, <=2m internal waste and >=1g/t Au >=1m downhole width, <=2m internal waste. All intercepts are down hole widths. Collar location and orientation information coordinates are MGA Zone 51, AHD RL. See Appendix 1 for additional details.

Above 0.3g/t Au cut off.

Hala IB		In	terval		Drill hole Collar Information					
Hole ID	From (m)	To (m)	Width (m)	Au (g/t)	Easting	Northing	RL	Depth (m)	Dip	Azimuth
TNRC001	125	128	3	15.2	688817	6819271	335	170	-60	315
TNRC004	13	14	1	0.73	688846	6819353	335	200	-60	314
and	65	66	1	0.42						
and	164	165	1	0.55						
and	172	174	2	4.68						
TNRC005	75	76	1	0.53	688835	6819367	335	142	-60	316
TNRC006	57	58	1	0.43	688808	6819393	335	118	-60	316
and	94	95	1	2.06						
and	99	102	3	15.4						
and	111	113	2	1.58						
TNRC007	43	44	1	0.34	688885	6819431	335	166	-59	316
and	81	83	2	3.77						
and	111	112	1	2.81						
and	129	133	4	0.38						
and	163	164	1	0.49						
TNRC008	84	88	4	25.9	688861	6819452	335	124	-60	316
and	94	96	2	0.94						
and	101	104	3	22.2						
and	110	112	2	0.48						
and	118	121	3	10.6						
TNRC009	22	23	1	3.68	688892	6819481	335	118	-60	315
and	86	91	5	10.0						
and	96	97	1	1.09						
TNRC010	190	191	1	0.39	688959	6189470	335	228	-61	316
and	207	212	5	13.1						
TNRC020	106	106	1	0.75	688850	6819462	335	160	-66.5	315
and	123	126	3	2.08						
	136	142	6	26.6						
	145	146	1	0.68						
	150	155	5	8.43 <sup>1</sup>						
TNRC022	232	233	1	0.60	6888940	6819433	335	240	-60	315



# 7 July 2021

Hole ID		In	Drill hole Collar Information							
noie iD	From (m)	To (m)	Width (m)	Au (g/t)	Easting	Northing	RL	Depth (m)	Dip	Azimuth
TNRC023	216	219	3	2.10	688854	6819349	335	270	-60	315
and	226	230	4	2.05						

Note 1: Intercept updated to include assay results received from missing samples 154m to 159m (refer ASX announcement 3 March 2021).

#### Above 1g/t Au cut off.

Hala ID		In	terval				Drill hole (	Collar Information		
Hole ID	From (m)	To (m)	Width (m)	Au (g/t)	Easting	Northing	RL	Depth (m)	Dip	Azimuth
TNRC001	125	127	2	22.4	688817	6819271	340	170	-60	315
TNRC004	172	174	2	4.68	688846	6819353	340	200	-60	314
THRC006	94	95	1	2.06	688808	6819393	340	118	-60	316
and	99	101	2	22.7						
and	111	112	1	2.85						
TNRC007	81	82	1	6.94	688885	6819431	340	166	-59	316
and	111	112	1	2.81						
TNRC008	84	87	3	34.2	688861	6819452	340	124	-60	316
and	101	103	2	33.0						
and	118	120	2	15.6						
TNRC009	22	23	1	3.68	688892	6819481	340	118	-60	315
and	86	91	5	10.0						
and	96	97	1	1.09						
TNRC010	208	211	3	21.5	688959	6189470	340	228	-61	316
TNRC020	123	125	2	2.66	688850	6819462	340	160	-66.5	315
and	138	142	4	39.7						
and	153	154	1	40.1 <sup>1</sup>						
TNRC023	217	219	2	2.05	688854	6819349	335	270	-60	315
and	228	229	1	7.26						

Note 1: Intercept updated to include assay results from missing samples 154m to 159m (refer ASX announcement 3 March 2021).

# Drill hole collar details (holes with no significant gold intervals listed above)

Hole ID		Dri	ll hole Co	llar Information		Command	
noie iD	Easting	Northing	RL	Depth (m)	Dip	Azimuth	Comment
TNRC002	688843	6819306	340	220	-60	315	
TNRC003	688823	6819321	340	170	-60	315	
TNRC019	688913	6819462	340	172	-61	316	Did not reach target depth
TNRC021	688859	6819428	340	42m	-60	315	Planned depth 150m, rods bogged at 42m, hole abandoned
TNRC024	688885	6819261	340	172	-60	315	Planned depth 280m, shanked bit at 172m, hole abandoned



# 7 July 2021

Hole ID		Dri	ll hole Co	llar Information		Commont	
noie iD	Easting	Northing	RL	Depth (m)	Dip	Azimuth	Comment
TNRC025	688854	6819349	340	120	-60	315	Planned depth 280m, shanked bit at 120m, hole abandoned

### Appendix 1: JORC (2012) Table 1 Report Tropicana North Drill Results

(for details relating to historic exploration results refer to the Company's ASX announcement dated 3 September 2020)

Section 1 Sampling Techniques and Data
(Criteria in this section apply to all succeeding sections.)

Criteria	JORC Code explanation	Commentary
Sampling techniques	<ul> <li>Nature and quality of sampling (eg cut channels, random chips, or specific specialised industry standard measurement tools appropriate to the minerals under investigation, such as down hole gamma sondes, or handheld XRF instruments, etc). These examples should not be taken as limiting the broad meaning of sampling.</li> <li>Include reference to measures taken to ensure sample representivity and the appropriate calibration of any measurement tools or systems used.</li> <li>Aspects of the determination of mineralisation that are Material to the Public Report.</li> <li>In cases where 'industry standard' work has been done this would be relatively simple (eg 'reverse circulation drilling was used to obtain 1 m samples from which 3 kg was pulverised to produce a 30 g charge for fire assay'). In other cases more explanation may be required, such as where there is coarse gold that has inherent sampling problems. Unusual commodities or mineralisation types (eg submarine nodules) may warrant disclosure of detailed information.</li> </ul>	TNRC prefix reverse circulation drill holes were sampled on 1m intervals. A nominal 3kg sample was collected from a rig mounted cyclone and cone splitter and pulverised to produce a 50 g charge for fire assay. Standards and blanks were inserted every 50m and duplicate samples taken every 50m. Every metre was submitted for gold analysis.
Drilling techniques	Drill type (eg core, reverse circulation, open-hole hammer, rotary air blast, auger, Bangka, sonic, etc) and details (eg core diameter, triple or standard tube, depth of diamond tails, face-sampling bit or other type, whether core is oriented and if so, by what method, etc).	<ul> <li>TNRC holes were drilled using 5.5 inch Reverse Circulation (RC) and a face- sampling bit.</li> </ul>
Drill sample recovery	<ul> <li>Method of recording and assessing core and chip sample recoveries and results assessed.</li> <li>Measures taken to maximise sample recovery and ensure representative nature of the samples.</li> <li>Whether a relationship exists between sample recovery and grade and whether sample bias may have occurred due to preferential loss/gain of fine/coarse material.</li> </ul>	<ul> <li>Drill hole sample recovery was assessed during drilling and deemed adequate for accurate and representative analysis. Low recoveries were noted on drill logs.</li> <li>Industry standards were used to recover and collect the samples, therefore the data are considered to be of sufficient quality for reporting of Exploration Results and the estimation of Mineral Resources.</li> </ul>
Logging	Whether core and chip samples have been geologically and geotechnically logged to a level of detail to support appropriate Mineral Resource estimation, mining studies and metallurgical	TNRC holes were logged in relatively high detail based on geological domains and are considered to have sufficient quality for the reporting of Exploration Results and the estimation of Mineral Resources.

Page | 12 www.carawine.com.au



# 7 July 2021

Criteria	JORC Code explanation	Commentary
Sub-sampling techniques and sample preparation	<ul> <li>studies.</li> <li>Whether logging is qualitative or quantitative in nature. Core (or costean, channel, etc) photography.</li> <li>The total length and percentage of the relevant intersections logged.</li> <li>If core, whether cut or sawn and whether quarter, half or all core taken.</li> <li>If non-core, whether riffled, tube sampled, rotary split, etc and whether sampled wet or dry.</li> <li>For all sample types, the nature, quality and appropriateness of the</li> </ul>	<ul> <li>TNRC reverse circulation holes were sampled on 1m intervals utilising a rig mounted cyclone and cone splitter. A nominal 3kg sample was collected and recorded if wet.</li> <li>The samples were pulverised at the Intertek Genalysis laboratory in Kalgoorlie (SP03 code).</li> </ul>
	<ul> <li>sample preparation technique.</li> <li>Quality control procedures adopted for all sub-sampling stages to maximise representivity of samples.</li> <li>Measures taken to ensure that the sampling is representative of the in situ material collected, including for instance results for field duplicate/second-half sampling.</li> <li>Whether sample sizes are appropriate to the grain size of the material being sampled.</li> </ul>	<ul> <li>Duplicate samples were taken 1 every 50 samples.</li> <li>Standards and blanks were inserted 1 every 50 samples.</li> <li>Modern industry standard techniques have been employed, and the data are considered to be of sufficient quality for the reporting of Exploration Result and the estimation of Mineral Resources.</li> </ul>
Quality of assay data and laboratory tests	<ul> <li>The nature, quality and appropriateness of the assaying and laboratory procedures used and whether the technique is considered partial or total.</li> <li>For geophysical tools, spectrometers, handheld XRF instruments, etc, the parameters used in determining the analysis including instrument make and model, reading times, calibrations factors applied and their derivation, etc.</li> <li>Nature of quality control procedures adopted (eg standards, blanks, duplicates, external laboratory checks) and whether acceptable levels of accuracy (ie lack of bias) and precision have been established.</li> </ul>	<ul> <li>All samples were sent to Intertek Genalysis Laboratories for low level gold assay (5ppb) using a 50g fire assay with AAS finish. Standards and blanks were submitted approximately 1 every 50 samples.</li> <li>The standard results were assessed and deemed to have acceptable accuracy and precision.</li> <li>Standard industry practices have been employed in the collection and assaying of samples from the tenement, with modern exploration and assay techniques conducted within a low-risk jurisdiction. The data are considered to have sufficient quality for the reporting of Exploration Results and the estimation of Mineral Resources.</li> </ul>
Verification of sampling and assaying	<ul> <li>The verification of significant intersections by either independent or alternative company personnel.</li> <li>The use of twinned holes.</li> <li>Documentation of primary data, data entry procedures, data verification, data storage (physical and electronic) protocols.</li> <li>Discuss any adjustment to assay data.</li> </ul>	<ul> <li>Significant intersections reported are reviewed by senior geological personnel from the Company.</li> <li>No twinned holes are reported.</li> <li>Data are electronically captured from field logs and stored in an electronic database managed by an external consultant</li> <li>No assay data have been adjusted</li> </ul>
Location of data points	<ul> <li>Accuracy and quality of surveys used to locate drill holes (collar and down-hole surveys), trenches, mine workings and other locations used in Mineral Resource estimation.</li> <li>Specification of the grid system used.</li> <li>Quality and adequacy of topographic control.</li> </ul>	<ul> <li>TNRC holes are located by GPS (X, Y &amp; Z accuracy +/- 5m)</li> <li>All coordinates are reported in the MGA94 – Zone 51 national grid</li> <li>Location data is considered to be of sufficient quality for reporting of Exploration Results, planned detailed surveying of the drill collars will enable data to be suitable for use in the estimation of Mineral Resources.</li> </ul>



# 7 July 2021

Criteria	JORC Code explanation	Commentary
Data spacing and distribution	<ul> <li>Data spacing for reporting of Exploration Results.</li> <li>Whether the data spacing and distribution is sufficient to establish the degree of geological and grade continuity appropriate for the Mineral Resource and Ore Reserve estimation procedure(s) and classifications applied.</li> <li>Whether sample compositing has been applied.</li> </ul>	<ul> <li>See figures in body of announcement for drill hole distribution.</li> <li>TNRC holes are spaced at nominally 40m x 30m across the Hercules prospect.</li> <li>Samples have not been composited.</li> </ul>
Orientation of data in relation to geological structure	<ul> <li>Whether the orientation of sampling achieves unbiased sampling of possible structures and the extent to which this is known, considering the deposit type.</li> <li>If the relationship between the drilling orientation and the orientation of key mineralised structures is considered to have introduced a sampling bias, this should be assessed and reported if material.</li> </ul>	<ul> <li>The gold mineralisation within Hercules is interpreted to be related to north-northeast trending structures with a sub-vertical dip. However, it should be noted that a number of alternative interpretations can be supported by the current dataset. Further work will be aimed at confirming the interpretation of the orientation and extent of mineralisation.</li> <li>The Hercules drilling line orientations are orientated northwest – southeast with the TNRC drill holes drilled towards 315 degrees grid. The intersections reported are not likely to reflect true widths due to the interpreted steep nature of the mineralisation.</li> </ul>
Sample security	The measures taken to ensure sample security.	TNRC pulps and rejects are currently stored at the Laboratory facility with the pulps to be returned to a secure Carawine storage facility
Audits or reviews	The results of any audits or reviews of sampling techniques and data.	No external audits of data from the current drilling program have been completed and are not considered necessary at this stage.

Section 2 Reporting of Exploration Results
(Criteria listed in the preceding section also apply to this section.)

Criteria	Statement	Commentary
Mineral tenement and land tenure status	<ul> <li>Type, reference name/number, location and ownership including agreements or material issues with third parties such as joint ventures, partnerships, overriding royalties, native title interests, historical sites, wilderness or national park and environmental settings.</li> <li>The security of the tenure held at the time of reporting along with any known impediments to obtaining a licence to operate in the area.</li> </ul>	<ul> <li>Exploration Licence E38/3244 is located 240km east of Laverton in Western Australia. The tenement was granted on 23/01/2018 and is due to expire on 22/01/2023.</li> <li>The tenement is part of the Thunderstruck Joint Venture between Carawine (90% interest) and Thunderstruck Investments Pty Ltd (10% interest) with Carawine acting as manager of the joint venture. Under the terms of the joint venture, Carawine will free-carry Thunderstruck to the completion of a BFS on any discovery, after which Thunderstruck may elect to contribute to further expenditure or dilute. A 1% royalty on minerals is payable to Beadell Resources Pty Ltd, a wholly owned subsidiary of Great Panther Mining Limited.</li> <li>The tenement is in good standing and there are no known impediments to obtaining a licence to operate in the area.</li> </ul>
Exploration done by other parties	Acknowledgment and appraisal of exploration by other parties.	<ul> <li>The results reported in this announcement relate to the first and second drilling program by Carawine on its Tropicana North project</li> <li>Historic results referred to in the announcement relate to work conducted by previous explorers, primarily Beadell Resources Ltd. For details relating to the historic data refer to the Company's ASX announcement dated 3 September 2020</li> </ul>

Page | 14 www.carawine.com.au



# 7 July 2021

Criteria	Statement	Commentary
Geology	Deposit type, geological setting and style of mineralisation.	Tropicana North comprises five geological domains  Western Felsic Domain comprising felsic and minor intermediate gneisses  Central Intermediate/Mafic Domain comprising intermediate to mafic gneisses with a Proterozoic granitoid core  Hercules Domain comprising intermediate gneiss with high Mg intrusives  Eastern Archaean Quartz Feldspar Gneiss Domain  Black Dragon Domain which is part of the eastern Biranup Zone of the Albany Fraser Orogen  Structures typically strike north-northeast potentially related to northwest directed thrusting. Gold mineralisation is generally associated with quartz-sulphide lodes with significant disseminated pyrite in the halo of the lodes. Shear related mineralisation contains significant biotite-pyrite alteration.
Drill hole Information	<ul> <li>A summary of all information material to the understanding of the exploration results including a tabulation of the following information for all Material drill holes:         <ul> <li>easting and northing of the drill hole collar</li> <li>elevation or RL (Reduced Level – elevation above sea level in metres) of the drill hole collar</li> <li>dip and azimuth of the hole</li> <li>down hole length and interception depth</li> <li>hole length.</li> </ul> </li> <li>If the exclusion of this information is justified on the basis that the information is not Material and this exclusion does not detract from the understanding of the report, the Competent Person should clearly explain why this is the case.</li> </ul>	See body of the announcement for details.
Data aggregation methods	<ul> <li>In reporting Exploration Results, weighting averaging techniques, maximum and/or minimum grade truncations (eg cutting of high grades) and cut-off grades are usually Material and should be stated.</li> <li>Where aggregate intercepts incorporate short lengths of high grade results and longer lengths of low grade results, the procedure used for such aggregation should be stated and some typical examples of such aggregations should be shown in detail.</li> <li>The assumptions used for any reporting of metal equivalent values should be clearly stated.</li> </ul>	Criteria for reporting weighted intervals are included with the relevant tables
Relationship between mineralisation widths and intercept lengths	<ul> <li>These relationships are particularly important in the reporting of Exploration Results.</li> <li>If the geometry of the mineralisation with respect to the drill hole angle is known, its nature should be reported.</li> <li>If it is not known and only the down hole lengths are reported, there</li> </ul>	<ul> <li>The geometry of the gold mineralisation at Hercules is interpreted to strike northeast and dip steeply. The drill holes were drilled at a nominal -60 degrees dip towards 315 degrees grid (MGA51). The reported results should not be considered true width.</li> <li>All drill results are reported as down hole lengths.</li> </ul>



# 7 July 2021

Criteria	Statement	Commentary
	should be a clear statement to this effect (eg 'down hole length, true width not known').	
Diagrams	Appropriate maps and sections (with scales) and tabulations of intercepts should be included for any significant discovery being reported These should include, but not be limited to a plan view of drill hole collar locations and appropriate sectional views.	See body of announcement for plan and section views and tabulations of significant assay intervals.
Balanced reporting	Where comprehensive reporting of all Exploration Results is not practicable, representative reporting of both low and high grades and/or widths should be practiced to avoid misleading reporting of Exploration Results.	All information considered material to the reader's understanding of the Exploration Results has been reported.
Other substantive exploration data	Other exploration data, if meaningful and material, should be reported including (but not limited to): geological observations; geophysical survey results; geochemical survey results; bulk samples – size and method of treatment; metallurgical test results; bulk density, groundwater, geotechnical and rock characteristics; potential deleterious or contaminating substances.	<ul> <li>Prospects Zeus, Diomedes, Hesperides and Achilles are historically defined based on augur holes spaced at 2,000m x 250m and infilled in places to 1,000m x 250m. Further work is required to assess the validity of these results.</li> <li>All information considered material to the reader's understanding of the Exploration Results has been reported.</li> </ul>
Further work	<ul> <li>The nature and scale of planned further work (eg tests for lateral extensions or depth extensions or large-scale step-out drilling).</li> <li>Diagrams clearly highlighting the areas of possible extensions, including the main geological interpretations and future drilling areas, provided this information is not commercially sensitive.</li> </ul>	Further work is described in the body of the announcement.