14 May 2020



HIGH GOLD GRADES AT HILL 800 CONTINUE

KEY POINTS

- High grade assays from drill hole H8DD022 targeting southern depth extensions of Hill 800:
 - o 67m @ 2.94g/t Au, 0.1% Cu from 231m, including
 - 48m @ 0.89g/t Au, 0.1% Cu from 231m, and
 - o 11m @ 13.9g/t Au, 0.2% Cu from 287m
- Mineralisation extended 80m down-dip to 200m below surface, deposit remains open
- High gold and copper grades define a continuous zone extending over 150m down dip
- Drill hole H8DD023 targeting shallow magnetic porphyry target intersects alteration consistent with copper-gold porphyry model:
 - Potassium-rich alteration and veining adjacent to magnetic high

Gold and base metals explorer Carawine Resources Limited ("Carawine" or "the Company") (ASX:CWX) is pleased to announced new results from its drilling program at Hill 800 which extend mineralisation at depth, with increased gold grades. Also announced today are results from a drill hole targeting the first of several magnetic anomalies, intersecting alteration typically associated with fertile copper-gold porphyry systems.

Hill 800 is an advanced gold-copper prospect within Carawine's 100%-owned Jamieson Project, located in northeast Victoria.

Assay results from drill hole H8DD022, targeting the down-dip and southern strike extent of Hill 800 mineralisation returned the following outstanding interval (Figure 1):

- 67m @ 2.94g/t Au, 0.1% Cu from 231m (cut to geological boundaries), including:
 - o 48m @ 0.89g/t Au, 0.1% Cu from 231m (0.3g/t Au cut-off), and;
 - 11m @ 13.9g/t Au, 0.2% Cu from 287m (0.3g/t Au cut-off), including:
 2m @ 74.8g/t Au, 0.4% Cu from 290m (1g/t Au cut-off).

(approximate true widths, see Figures 1 & 2 and Appendices for further details)

This latest interval contains sulphide rich quartz vein sets, which define a very high-grade gold zone within Hill 800 with a down-dip extent of at least 150m when combined with similar high-grade intervals in surrounding drill holes. Drill hole H8DD022 has extended mineralisation at Hill 800 by at least 80m down-dip, where it remains open at depth and along strike to the south (Figure 2).

Drill hole H8DD023, designed to test the M14 magnetic anomaly porphyry target, intersected minor potassic alteration and elevated geochemical pathfinder elements consistent with the Company's coppergold porphyry exploration model (Figure 4). The results are encouraging because they support the potential for other magnetic targets in the region to be associated with porphyry-related mineralisation.

Carawine Managing Director Mr David Boyd said the exceptional gold and copper grades intersected in H8DD022 have improved the Hill 800 deposit both in terms of size and grade, further establishing the potential for Hill 800 to be a significant deposit.

"Hill 800 remains open to the south, and at depth, with these latest results establishing a zone of extremely high gold grades within a broad, lower grade gold-copper mineralised system. We will now commence further technical studies including petrology, multi-element geochemistry and three dimensional modelling to evaluate the next steps for Hill 800, which may include additional extensional drilling and/or deeper drilling to search for its interpreted porphyry source," Mr Boyd said.



14 May 2020

"Drill hole H8DD023 tested the first of several magnetic anomaly porphyry targets in the Hill 800 region, with the results giving us confidence that we are on the right track in our search for a copper-gold porphyry system at Jamieson. The results from this hole and those from drill hole H8DD021, which also returned similar porphyry-related signatures, will be further examined and factored into our planning for the resumption of exploration activities at Jamieson later this year."

"The Company will now focus on advancing exploration at its Paterson and Fraser Range projects in Western Australia, where our joint venture partners have indicated drilling and geophysical programs are planned to commence later this quarter. Carawine will also advance its 100%-held tenements in the Fraser Range and Paterson provinces, with target generation activities already in progress."

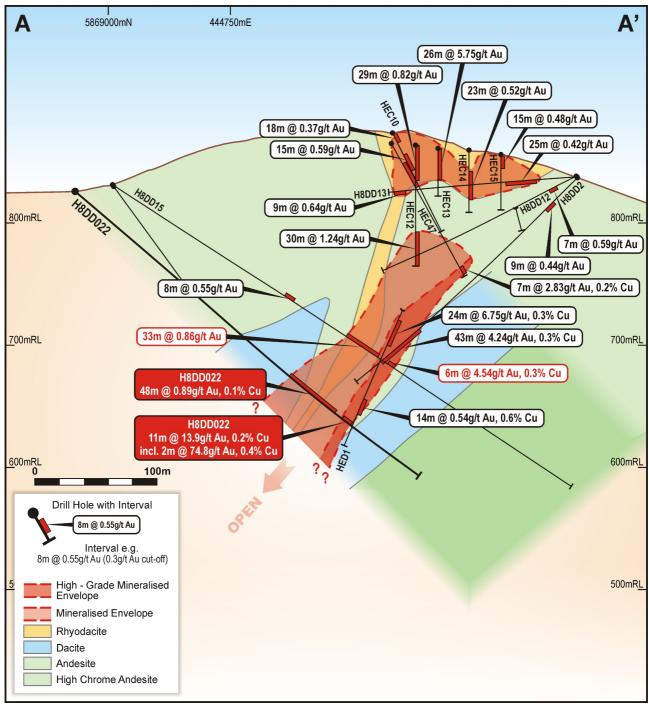


Figure 1: H8DD022 cross section highlighting the down-dip continuity of the high-grade mineralisation (window \pm -10m).



14 May 2020

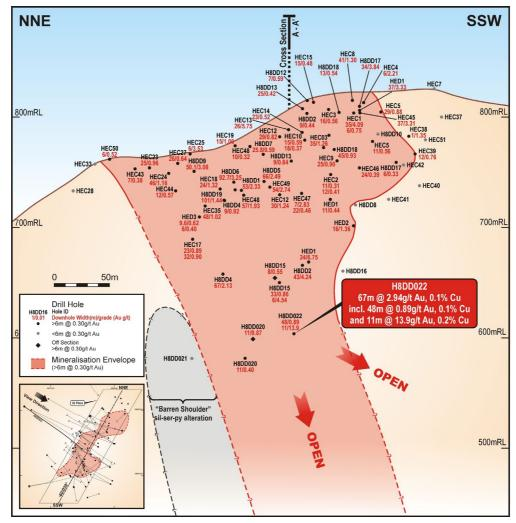


Figure 2: Hill 800 long projection in plane of mineralisation, looking southeast.

Drill Hole H8DD022

H8DD022 was designed to test the depth extents of high-grade copper and gold mineralisation at Hill 800 at around 200m below surface. The drill hole intersected a broad zone of gold and copper mineralisation returning an interval of 67m @ 2.94g/t Au, 0.1% Cu from 231m, based on geological boundaries. This has extended the Hill 800 mineralisation by about 80m down dip from the previously reported interval of 43m @ 4.24g/t Au, 0.3% Cu from 177m in drill hole H8DD002 (refer ASX announcement 27 May 2019) (Figures 1 & 2).

At a 0.3g/t Au cut-off the interval includes 48m @ 0.89g/t Au, 0.1% Cu from 231m,hosted within dacite, rhyodacite and andesite, and contains a number of intervals above a 1g/t Au cut-off, including 3m @ 3.00 g/t Au, 0.15% Cu from 236m and 11m @ 1.85g/t Au from 255m (Figure 1, Table 1). The 11m zone from 255m is associated with silica-sericite-pyrite altered rhyodacite similar to that intersected up-dip in drill hole H8DD015 which returned an interval of 22m @ 1.12g/t Au from 230m (refer to ASX Announcement 27 May 2019). Outside this zone, mineralisation is associated with pyrite and chalcopyrite-rich quartz veins in dacite and andesite (Figure 1).

The high-grade interval of 11m @ 13.9g/t Au, 0.2% Cu (0.3g/t Au cut-off) from 287m, including 2m @ 74.8g/t Au, 0.4% Cu (1g/t Au cut-off) from 290m, is associated with a pyrite and chalcopyrite-rich quartz vein array in andesite and correlates with other high-grade intervals with the same mineralisation style intersected up dip. These include 24m @ 6.75g/t Au, 0.3% Cu from 175m (HED1); 43m @ 4.24g/t Au, 0.3% Cu from 177m (H8DD002); 7m @ 4.54g/t Au, 0.3% Cu from 270m (H8DD015); and 7m @ 2.83g/t Au, 0.2% Cu from 139m (HEC47) (Figure 1).

Page | 3 www.carawine.com.au



14 May 2020

These intervals define a linear, high-grade mineralised zone which extends for at least 150m down-dip and remains open (Figures 1 & 2). Within the zone are individual 1m samples ranging from 13.7g/t Au (HEC47) up to 148g/t Au (H8DD022) and 0.4% Cu (H8DD022) up to 2.1% Cu (HED1), highlighting its exceptionally high gold and copper grades and nuggety nature. The style of mineralisation in this zone, previously referred to as "stringer zone" mineralisation, is characterised by a vein array comprising chalcopyrite-pyrite-quartz veins and chalcopyrite-pyrite veinlets, with narrow sericite vein selvedges in chlorite-altered andesite. The vein array appears to post-date the rhyodacite-hosted gold mineralisation and is likely to have been remobilised from this earlier mineralisation during subsequent regional metamorphism. This high-grade zone represents a priority exploration target at Hill800.

Both the 48m @ 0.89g/t Au, 0.1% Cu and 11m @ 13.9g/t Au, 0.2% Cu intervals have elevated coppergold porphyry pathfinder elements with the 48m zone returning 11.6ppm Te, 8.4ppm Se and 2.2ppm Bi, and the 11m interval returning 19.8ppm Te, 3.3ppm Se and 18.1ppm Bi. This further supports a coppergold porphyry source to the mineralisation at Hill 800.

It is worth noting that the extremely high gold grade sample in H8DD022 caused a delay in assay turnaround as the assay laboratory had to complete an additional analytical method reserved for overrange (>100g/t Au) samples. A full description of the geology, alteration, and geochemistry of drill hole H8DD022 is provided in Appendix 1, Table 1, and Appendix 2.

Drill Hole H8DD023

H8DD023 was designed to test the M14 (shallow) and M2 (deep) magnetic anomaly porphyry targets, about 700m south of Hill 800. The hole was drilled to a depth of 200m, testing the M14 anomaly, then capped at surface and conditioned so that it can be re-entered at a later date and continued to around 600m in order to test the deeper M2 magnetic porphyry target (Figures 3 & 6).

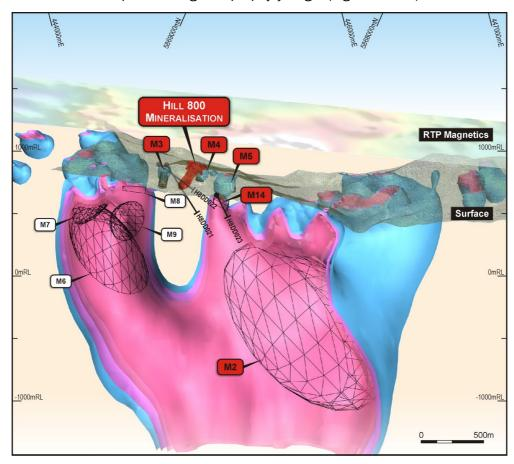


Figure 3: Slice through the 3D magnetic inversion and anomaly model results in the Hill 800 area, looking towards the northeast (refer ASX announcement 29 January 2020).



14 May 2020

The drill hole intersected a magnetic unit between 92m and 148m recording elevated magnetic susceptibility values averaging 1.43×10^{-3} SI, correlating with the position of the targeted modelled magnetic anomaly (Figure 6). A zone of quartz and epidote-altered andesite was intersected between 77m and 88m, containing likely potassium-feldspar veins and boxworks after sulphide in quartz veins (Figure 5). From 136m to 169m, elevated potassium averaging 3.27% (high of 5.58%) associated with anomalous sodium depletion (0.02%) is interpreted to represent increased potassic alteration in the form of sericite (Figure 6).

Elevated molybdenum (Mo), an important geochemical vector to porphyry copper-gold mineralisation, was intersected from 162m with a 7m interval averaging 8.81ppm Mo. Weakly anomalous gold (peak of 1m @ 0.11g/t Au from 185m) and copper (peak 1m @ 658ppm Cu from 149m) grades were returned.

The results from drill hole H8DD023 are considered encouraging in the context of the Company's coppergold porphyry exploration model for the Jamieson Project, especially given this is just the first hole to be directly targeted at one of the modelled magnetic anomalies. The M14 magnetic anomaly appears to be associated with an alteration assemblage and geochemical vectors consistent with the exploration model (Figure 4), increasing the potential for one of the remaining untested magnetic anomaly targets to be related to a mineralised copper-gold porphyry system. Further details are included in Appendix 2.

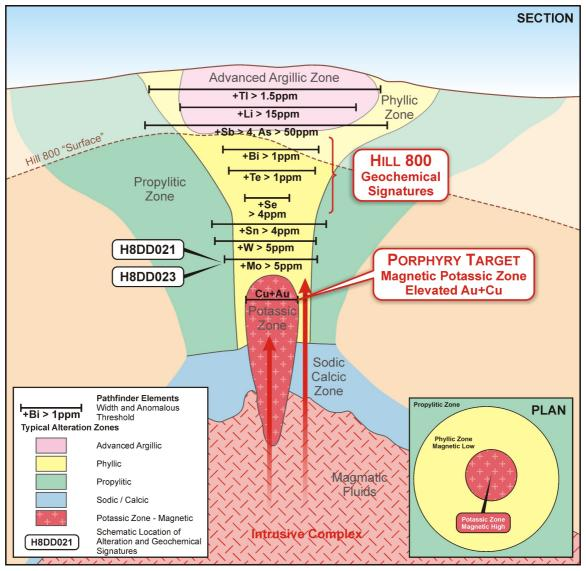


Figure 4: Schematic diagram showing typical porphyry copper-gold mineral system pathfinder geochemical and alteration patterns relative to observations at Hill 800. Note distances in this diagram are relative, not absolute (refer ASX announcement 11 September 2019).

14 May 2020





Figure 5: Example of potassic veins, alteration and boxworks after sulphide (H8DD023, 80.5m, NQ core).

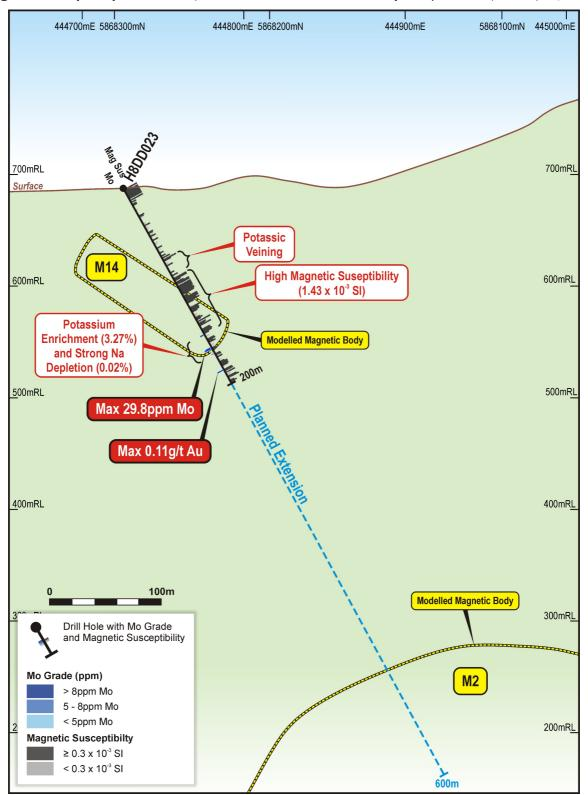


Figure 6: Cross section through H8DD023 showing molybdenum grades and magnetic response.

Page | 6 www.carawine.com.au



Company Update



Carawine has a strong portfolio of 100%-owned exploration projects and high-quality earn-in and joint venture agreements, all of which are well positioned for increased exploration activity during the remainder of 2020 and beyond (Figure 7).

At Jamieson, magnetic anomaly porphyry targets in and around Hill 800, extensions to Hill 800, and high-grade gold and zinc targets at the Rhyolite Creek prospect remain to be tested. Exploration at Jamieson is currently planned to resume from November, at the end of the state government-imposed annual winter closure period.

As reported in the Company's March 2020 Quarterly Activities Report (refer ASX announcement 30 April 2020), Carawine's earn-in and joint venture partners Rio Tinto Exploration Pty Ltd ("RTX"), Fortescue Metals Group ("Fortescue") and IGO Ltd ("IGO") continue to manage the Company's significant tenement positions in the Paterson and Fraser Range regions of Western Australia, where recent discoveries on neighbouring properties have brought significant additional interest.

In the Paterson region, Rio Tinto Exploration is currently processing the results of an airborne geophysical survey flown late in 2019. Drilling of the Javelin, Discus and Wheeler coincident magnetic/gravity anomaly targets in the Baton tenements is planned to commence next quarter, along with ground geophysical surveys over the Red Dog tenement. Fortescue is continuing to compile data and design airborne geophysical surveys over the tenements, with potential commencement of airborne surveys late in the current quarter. In the Fraser Range region, IGO have planned ground geophysical surveys and drilling to commence at the Big Bullocks tenement next quarter.

The Company also has several early-stage 100%-owned properties in the Paterson and Fraser Range regions and will be advancing these over the coming months with target generation activities planned.

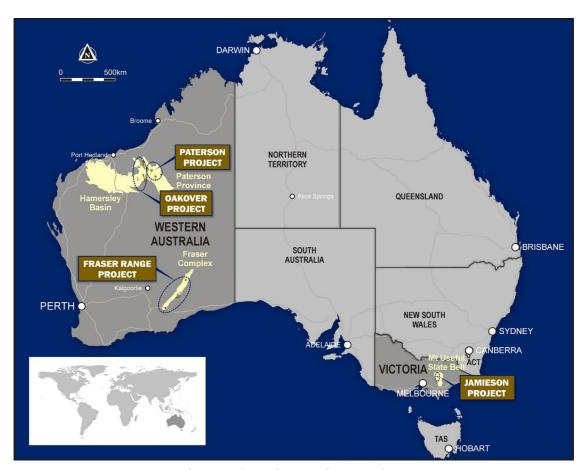


Figure 7: Carawine's project locations.



14 May 2020

Further details of the Company's projects are available from the Projects page of the Company's website www.carawine.com.au .

This announcement was authorised for release by the Company's Board of Directors.

ENDS

For further information please contact:

David Boyd Managing Director Tel: +61 8 6319 0400 info@carawine.com.au Media: Paul Ryan
Citadel-MAGNUS
Tel: +61 8 6160 4900
prvan@citadelmagnus.com

COMPLIANCE STATEMENTS

REPORTING OF EXPLORATION RESULTS AND PREVIOUSLY REPORTED INFORMATION

The information in this announcement that relates to Exploration Results is based on information compiled by Mr Michael Cawood, a Competent Person who is a Member of the Australasian Institute of Mining and Metallurgy (AusIMM). Mr Cawood holds shares and options in and is a full-time employee of Carawine Resources Ltd and has sufficient experience that is relevant to the style of mineralisation and type of deposit under consideration and to the activities being undertaken to qualify as a Competent Person as defined in the 2012 Edition of the 'Australasian Code for Reporting of Exploration Results, Mineral Resources and Ore Reserves' (the "JORC Code (2012)"). Mr Cawood consents to the inclusion in this announcement of the matters based on his information in the form and context in which it appears.

This announcement includes information that relates to Exploration Results prepared and first disclosed under the JORC Code (2012) and extracted from the Company's previous ASX announcements, with the Competent Person for the relevant original market announcement indicated in italics, as follows:

- Jamieson: "Strong Copper-Gold Porphyry Indicators in Latest Drill Results from Hill 800" 30 March 2020 (M Cawood)
- Jamieson: "New High-Grade Zone Discovered at Hill 800" 28 February 2020 (M Cawood)
- Jamieson: "Jamieson Project Drilling Progress Update" 29 January 2020 (M Cawood)
- Jamieson: "New Porphyry Copper-Gold Targets in Victoria" 3 December 2019 (M Cawood)
- Jamieson: "Copper-gold Porphyry Targets at Hill 800" 11 September 2019 (M Cawood)
- Jamieson: "New Gold Prospects Defined at Jamieson" 15 July 2019 (M Cawood)
- Jamieson: "Gold Zone Extended with Latest Results from Hill 800" 27 May 2019 (M Cawood)
- Jamieson: "Exceptional First Results from Hill 800 Drilling" 7 June 2018 (M Cawood)

This announcement also refers to information extracted from, and first disclosed in the Company's previous ASX Announcements as follows:

• Jamieson: "Carawine Targets Copper-Gold Porphyries at its Victorian Jamieson Project" 16 October 2019

Copies of these are available from the ASX Announcements page of the Company's website: www.carawine.com.au
The Company confirms that it is not aware of any new information or data that materially affects the information included in the relevant market announcements. Where the information relates to Exploration Results the Company confirms that the form and context in which the competent person's findings are presented have not been materially modified from the relevant original market announcements.

FORWARD LOOKING AND CAUTIONARY STATEMENTS

Some statements in this announcement regarding estimates or future events are forward-looking statements. They include indications of, and guidance on, future earnings, cash flow, costs and financial performance. Forward-looking statements include, but are not limited to, statements preceded by words such as "planned", "expected", "projected", "estimated", "may", "scheduled", "intends", "anticipates", "believes", "potential", "predict", "foresee", "proposed", "aim", "target", "opportunity", "could", "nominal", "conceptual" and similar expressions. Forward-looking statements, opinions and estimates included in this report are based on assumptions and contingencies which are subject to change without notice, as are statements about market and industry trends, which are based on interpretations of current market conditions. Forward-looking statements are provided as a general guide only and should not be relied on as a guarantee of future performance. Forward-looking statements may be affected by a range of variables that could cause actual results to differ from estimated results and may cause the Company's actual performance and financial results in future periods to materially differ from any projections of future performance or results expressed or implied by such forward-looking statements. So, there can be no assurance that actual outcomes will not materially differ from these forward-looking statements.





ABOUT CARAWINE RESOURCES

Carawine Resources Limited is an exploration company whose primary focus is to explore for and develop economic gold, copper and base metal deposits within Australia. The Company has four projects, each targeting high-grade deposits in well-established mineralised provinces throughout Australia.

JAMIESON PROJECT (Au-Cu, Zn-Au-Ag)

The Jamieson Project is located near the township of Jamieson in the northeastern Victorian Goldfields and comprises granted exploration licences EL5523 and EL6622, covering an area of about 120 km² and containing the Hill 800 gold-copper and Rhyolite Creek copper-gold and zinc-gold-silver prospects within Cambrian-aged felsic to intermediate volcanics.

Hill 800 was discovered by New Holland Mining NL (New Holland) in 1994, following sampling of outcropping gold-rich gossans, with drilling returning results with significant widths and high gold grades. The Rhyolite Creek Prospect, located about 5km south of Hill 800, was discovered in 2008, with diamond drilling intersecting a zone of strong alteration and sulphide mineralisation returning high grade zinc, gold and silver assay values.

PATERSON PROJECT (Au-Cu, Cu-Co)

The Paterson Project, situated in the Paterson Province at the eastern edge of the Pilbara Craton, is dominated by Proterozoic age rocks of the Rudall Metamorphic Complex and the overlying Yeneena Supergroup. The Paterson area is host to the Telfer Au-Cu deposit, and the Nifty and Maroochydore stratabound Cu-(Co) deposits.

Carawine's Paterson Project comprises six granted exploration licences and eight exploration licence applications (three subject to ballot) over an area of about 1,500km² across nine regions. These are named Red Dog, Baton (West Paterson JV tenements); Lamil Hills, Trotman South and Sunday (Coolbro JV tenements), and; Cable, Puffer, Eider, Magnus and Three Iron (Carawine 100%).

Carawine has a farm-in and joint venture agreement with Rio Tinto Exploration Pty Ltd ("RTX"), a wholly owned subsidiary of Rio Tinto Limited (ASX:RIO), whereby RTX have the right to earn up to 80% interest in the Baton and Red Dog tenements by spending \$5.5 million in six years to earn 70% interest and then sole funding to a prescribed milestone (the "West Paterson JV").

Carawine has a farm-in and joint venture agreement with FMG Resources Pty Ltd, a wholly owned subsidiary of Fortescue Metals Group Ltd ("Fortescue") (ASX:FMG), whereby Fortescue have the right to earn up to 75% interest in the Lamil Hills, Trotman South and Sunday tenements by spending \$6 million in seven years (the "Coolbro JV").

The Company retains full rights on its remaining five exploration licence applications.

OAKOVER PROJECT (Cu, Co, Mn, Fe)

Located in the highly prospective Eastern Pilbara region of Western Australia, the Oakover Project comprises eight granted exploration licences with a total area of about 800km², held 100% by the Company. The Oakover Project is centred on the Proterozoic Oakover Basin and is prospective primarily for copper and manganese.

FRASER RANGE PROJECT (Ni-Cu-Co)

The Fraser Range Project includes 6 granted exploration licences in five areas: Red Bull, Bindii, Big Bullocks, Similkameen and Big Bang, and three exploration licence applications Willow and Fern (subject to ballot) and Bullpen, in the Fraser Range region of Western Australia. The Project is considered prospective for magmatic nickel-sulphide deposits such as that at the Nova nickel-copper-cobalt operation. Carawine has a joint venture with IGO Limited ("IGO") (ASX:IGO) over the Red Bull, Bindii, Big Bullocks and Similkameen tenements (the Fraser Range Joint Venture). IGO currently hold a 51% interest in these tenements and can earn an additional 19% interest by spending \$5 million by the end of 2021. The remaining tenements are held 100% by Carawine.

ASX Code: CWX Market Capitalisation (at \$0.20/share): A\$15 million

Issued shares: 77.3 million Cash (at 31 March 2020): A\$2.3 million

14 May 2020

Carawine Resources Limited ACN 611352348

Appendix 1

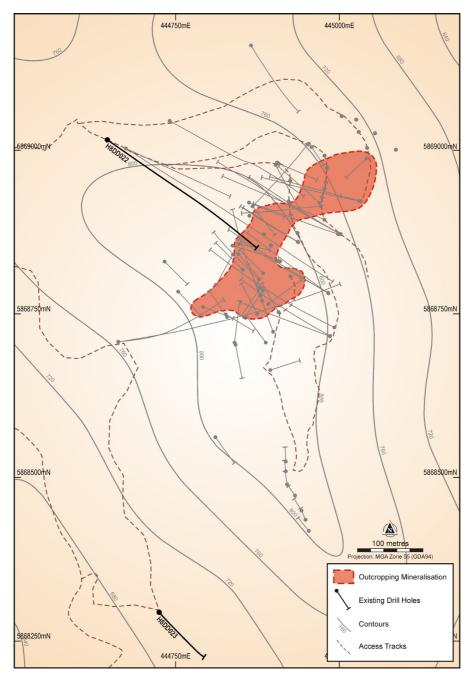


Figure 8: Hill 800 plan view with outline of outcropping Hill 800 gossan.

Drill Hole H8DD022 Detailed Description

Om to 174m

The drill hole was collared in weathered andesite, comprising mainly lavas and breccias, with moderate chlorite and sericite alteration from the base of weathering at 96m to 174m. The contact with the underlying dacite volcaniclastic is faulted.

174m to 251.5m

From 174m to 251.5m, the drill hole intersected a geochemically distinct dacite volcaniclastic with minor intervals of semi-massive sulphides (181.4 – 182m and 225.1 – 225.4m) and an increase in silica-sericite and pyrite alteration. The volcaniclastic contains elevated gold and copper grades increasing at depth with significant mineralisation commencing at 231m and continuing into the underlying andesite



14 May 2020

and rhyodacite. The interval returned 48m @ 0.89g/t Au, 0.1% Cu from 231m associated mainly with chalcopyrite/pyrite siliceous veins

251.5m to 257.1m

From 251.5m to 257.1m, a minor mineralised interval of andesite breccia containing silica-sericite-pyrite altered clasts and chalcopyrite/pyrite siliceous veins.

257.1m to 266.1m

A foliated rhyodacite between 257.1m and 266.1m is associated with silica-sericite-pyrite alteration (Figure 9) and elevated gold grades (9m @ 2.00g/t Au from 257m). The rhyodacite is the down-dip extension of the same unit intersected in H8DD015 (22m @ 1.12g/t Au from 230m) (Figure 1).

266.1m to 301m

The drill hole intersected andesite lavas, hyaloclastites and polymict breccias from 266.1m to 301m. Gold and copper mineralisation continues to a depth of 279m associated with chalcopyrite/pyrite siliceous veins. Between 279m and 287m, a lower gold grade interval occurs in an andesite hyaloclastite prior to a high-grade gold interval of 11m @ 13.9g/t Au, 0.2% Cu from 287m including 2m @ 74.8g/t Au, 0.4% Cu from 290m associated with chalcopyrite/pyrite siliceous veins.

301m to 334m

From 301m to 334m, the drill hole intersected a dacitic volcaniclastic with a similar geochemical signature to the interval intersected between 174m to 251.1m. The unit has minor intervals of unmineralised silica-sericite-pyrite alteration.

334m to 365.4m (EOH)

The hole was completed in a high chrome (>100ppm) andesite identical in composition to the andesite intersected in the bottom of H8DD015 (Figure 1). The interval contains chlorite altered porphyritic lavas and is unmineralised.



Figure 9: H8DD022 – silica-sericite-pyrite alteration 260.4m.



14 May 2020

Table 1. Hill 800 diamond drill hole assay results

Significant intervals defined using geological boundaries and/or nominally >=0.3g/t Au, >=6m downhole width, <=6m internal waste, and >=1.00g/t Au, >=1m downhole width, <=3m Internal waste. All intercepts are down hole widths. Collar location and orientation information coordinates are MGA Zone 55, AHD RL. See Appendix 1 for additional details.

Above 0.3g/t Au cut off.

Hole ID	Depth From	Double To (m)		Inter	val				Drill hol	e Colla	r Information	1	
Hole ID	(m)	Depth To (m)	Width (m)	Au (g/t)	Cu (>0.1%)	Zn (>0.1%)	Ag (>5ppm)	Easting	Northing	RL	Depth (m)	Dip	Azimuth
H8DD001	71	123	52	2.37				445,005	5,868,868	748	140	-11.5	288
H8DD002	28	37	9	0.44				444,985	5,868,781	787	246.3	-44.5	301
and ³	177	220	43	4.24	0.3								
H8DD003	29	35	6	0.33	0.3			445,005	5,868,868	748	245.3	-48.5	298.5
H8DD004 ⁴	80	89	9	0.92				445,005	5,868,869	748	248.1	-30.5	299
and	143	210	67	2.13	0.1								
H8DD005	34	100	66	2.49				444,939	5,868,859	785	134.8	-39.5	299
H8DD006 ¹	2.3	95	92.7	3.29				444,972	5,868,915	754	125.5	-11.5	264
H8DD007	39.7	63	23.3	0.64				444,939	5,868,859	785	101	-11.5	301
H8DD009 ²	16.9	67	50.1	3.08				444,969	5,868,920	754	90.7	-21	313
H8DD011A	114	128	14	0.33				445,035	5,868,925	720	225.6	-50	285
H8DD012	18	25	7	0.59				444,984	5,868,781	787	176.6	-26	302.5
H8DD013	33	58	25	0.42				444,985	5,868,781	787	154.6	-3.5	304.5
and	141	150	9	0.64									
H8DD014	76.2	82	5.8	0.58	1.0			445,035	5,868,925	720	170.9	-24	280
and	155	160	5	0.42									
H8DD015	168	176	8	0.55			6.94	444,674	5,869,003	781	449.6	-33	119.5
and	229	262	33	0.86									
and	270	276	6	4.54	0.3								
H8DD017	0	34	34	3.84			37.2	444,882	5,868,792	825	102	-59	214
and	90	96	6	0.33									
H8DD018	6	19	13	0.54				444,884	5,868,810	824	201	-60	315
and	30	75	45	0.93	0.1								
H8DD019	21	122	101	1.44				444,977	5,868,894	752	192.3	-27	295.5
H8DD020	179	190	11	9.87	0.3	0.1	14.6	444,674	5,869,001	780	309	-53	110.5



14 May 2020

Hole ID	Depth From	Doubh To (m)		Interv	Interval			Drill hole Collar Information					
noie iD	(m)	Depth To (m)	Width (m)	Au (g/t)	Cu (>0.1%)	Zn (>0.1%)	Ag (>5ppm)	Easting	Northing	RL	Depth (m)	Dip	Azimuth
and	228	239	11	0.4									
H8DD022	231	279	48	0.89	0.1			444,646	5,869,016	776	365.4	-40	125.5
and	287	298	11	13.9	0.2								

Notes:

- 1 Core loss between 0–2.3m, 4-5.5m, 6.6-7.4m and 9.9-13m, core loss intervals conservatively assume a gold grade of 0g/t.
- 2 Core loss between 41-44.3m, core loss intervals conservatively assume a gold grade of 0g/t.
- 3 Includes results from previously unsampled core, originally reported intercept was 37m @ 4.91g/t Au, 0.4% Cu from 177m (see ASX announcement dated 25 June 2018)
- 4 Includes the extension 163.1m to 248.1m

Above 1g/t Au cut off.

Hele ID	Hole ID Depth Depth To (m)		Interval					Drill hole Collar Information					
Hole ID	From (m)	Depth 10 (m)	Width (m)	Au (g/t)	Cu (>0.1%)	Zn (>0.1%)	Ag (>5ppm)	Easting	Northing	RL	Depth (m)	Dip	Azimuth
H8DD001	90	120	30	3.76				445,005	5,868,868	748	140	-11.5	288
H8DD002	177	178	1	1.38				444,985	5,868,781	787	246.3	-44.5	301
and	182	192	10	5.66	0.9	0.1							
and	203	208	5	24.1	0.4	0.1							
H8DD003	97	98	1	8.39	0.6	0.2	5.47	445,005	5,868,868	748	245.3	-48.5	298.5
H8DD004 ⁴	80	85	5	1.39				445,005	5,868,869	748	248.1	-30.5	299
and ³	157	174	17	6.62	0.3								
and	191	192	1	1.32									
and	203	210	7	2.27									
H8DD005	35	37	2	2.03				444,939	5,868,859	785	134.8	-39.5	299
and	42	83	41	2.79									
and	90	100	10	3.88	0.1								
H8DD006 ¹	2.3	14	11.7	5.86				444,972	5,868,915	754	125.5	-11.5	264
and	20	21	1	1.13									
and	28	32	4	1.09									
and	40	41	1	3.34									
and	49	50	1	1.47									
and	58	89	31	6.64									
H8DD007	45	46	1	1.05				444,939	5,868,859	785	101	-11.5	301
and	59	63	4	1.48									
H8DD009 ²	19	22.2	3.2	4.97			7.75	444,969	5,868,920	754	90.7	-21	313
and	26	32.2	6.2	2.57									
and	36	41	5	1.84									

www.carawine.com.au



14 May 2020

5	Depth	Double To (m)		Inter	val			Drill hole Collar Information					
Hole ID	From (m)	Depth To (m)	Width (m)	Au (g/t)	Cu (>0.1%)	Zn (>0.1%)	Ag (>5ppm)	Easting	Northing	RL	Depth (m)	Dip	Azimuth
and	44.3	67	22.7	4.82									
H8DD011A	118	119	1	1.27				445,035	5,868,925	720	225.6	-50	285
H8DD012	18	19	1	1.19			15	444,984	5,868,781	787	176.6	-26	302.5
and	23	24	1	1.49			5.26						
and	71	72	1	1.63									
and	149	150	1	10.1	0.2								
H8DD013	39	42	3	1.15	0.4			444,985	5,868,781	787	154.6	-3.5	304.5
and	141	142	1	2.09									
H8DD014	81	82	1	1.51	2.0		23	445,035	5,868,925	720	170.9	-24	280
H8DD015	174	175	1	2.78			30.6	444,675	5,869,002	780	449.6	-33	119.5
H8DD015 ³	230	252	22	1.12									
and	270	272	2	13.3	0.6								
H8DD017	0	23	23	5.06				444,882	5,868,792	825	102	-59	214
and	27	31	4	2.39	0.3		307						
H8DD018	17	18	1	1.94	0.2			444,884	5,868,810	824	201	-60	315
and	30	37	7	1.51									
and	42	47	5	1.21	0.1								
and	53	59	6	1.97									
and	62	63	1	1.24									
H8DD019	21	22	1	12.5				444,977	5,868,894	752	192.3	-27	295.5
and	45	52	7	2.23									
and	58	60	2	2.68									
and	66	70	4	1.56									
and	73	74	1	1.07									
and	77	78	1	1.5									
and	83	95	12	4.32									
and	101	105	4	2.04									
and	115	120	5	2.31									
H8DD020	179	183	4	26.7	0.7	0.2	38.7	444,674	5,869,001	780	309	-53	110.5
and	238	239	1	2.08	0.1								
H8DD022	231	232	1	1.93	0.1			444,646	5,869,016	776	365.4	-40	125.5
and	236	239	3	3.00	0.1								
and	255	266	11	1.85								İ	
and	274	275	1	1.49	0.4							İ	
and	277	278	1	1.13	0.6								



14 May 2020

Hole ID	Depth	Depth To (m)		Interval			Drill hole Collar Information						
noie iD	From (m)	Depth 10 (m)	Width (m)	Au (g/t)	Cu (>0.1%)	Zn (>0.1%)	Ag (>5ppm)	Easting	Northing	RL	Depth (m)	Dip	Azimuth
and	290	292	2	74.8	0.4		6.12						

¹ Core loss between 0-2.3m, 4-5.5m, 6.6-7.4m and 9.9-13m, core loss intervals assume a gold grade of 0g/t.

Above 10g/t Au cut off (current "H8DD" and historic "HE" drill holes).

	Depth From			Interval			Drill hole Collar Information						
Hole ID	(m)	Depth To (m)	Width (m)	Au (g/t)	Cu (>0.1%)	Zn (>0.1%)	Ag (>5ppm)	Easting	Northing	RL	Depth (m)	Dip	Azimuth
H8DD001	92	93	1	11.8				445,005	5,868,868	748	140	-11.5	288
and	99	100	1	10.2									
and	112	114	2	13.4									
H8DD002	185	186	1	16.7	1.1		6.01	444,985	5,868,781	787	246.3	-44.5	301
and	191	192	1	21.3	1.5								
and	203	208	5	24.1	0.4	0.1							
H8DD004	162	163.1	1.1	10.3	1.0		6.96	445,005	5,868,869	748	248.1	-30.5	299
and	116	117	1	20.2	0.3								
and	172	174	2	37.5	0.3								
H8DD005	45	46	1	10.4				444,939	5,868,859	785	134.8	-39.5	299
and	93	94	1	18.3	0.2								
H8DD006	2.3	4	1.7	28.5				444,972	5,868,915	754	125.5	-11.5	264
and	69	74	5	24.0	0.1								
H8DD009	50	52	2	25.8	0.2			444,969	5,868,920	754	90.7	-21	313
H8DD012	149	150	1	10.1	0.2			444,984	5,868,781	787	176.6	-26	302.5
H8DD015	271	272	1	24.9	0.6	0.1		444,675	5,869,002	780	449.6	-33	119.5
H8DD017	15	16	1	21.6				444,882	5,868,792	825	102	-59	214
H8DD019	21	22	1	12.5				444,977	5,868,894	752	192.3	-27	295.5
and	85	86	1	12.7	0.2								
and	87	88	1	13.4									
H8DD020	179	181	2	52.9	1.5	0.3	76.5	444,674	5,869,001	780	309	-53	110.5
H8DD022	291	292	1	148	0.4			444,646	5,869,016	776	365.4	-40	125.5
HEC01	16	17	1	10.6				444,880	5,868,778	824	101	-60	338
and	28	29	1	11.4									
HEC03	64	65	1	16.3	1.1			444,884	5,868,812	826	101	-60	315
HEC09	79	80	1	14.8	0.2			444,846	5,868,841	832	101	-60	139

² Core loss between 41-44.3m, core loss intervals conservatively assume a gold grade of 0g/t.

³ Includes 4m of internal dilution

⁴ Includes the extension 163.1m to 248.1m



14 May 2020

11-1-10	Depth From	Double To (m)		Inter	val				Drill hol	e Colla	r Informatior	1	
Hole ID	(m)	Depth To (m)	Width (m)	Au (g/t)	Cu (>0.1%)	Zn (>0.1%)	Ag (>5ppm)	Easting	Northing	RL	Depth (m)	Dip	Azimuth
HEC12	93	94	1	23.2				444,885	5,868,872	813	99	-90	0
HEC13	0	3	3	38.8				444,895	5,868,855	815	39	-90	0
HEC27	36	37	1	38.4				444,977	5,868,941	775	45	-90	0
HEC45	16	20	4	12.1				444,880	5,868,790	825	101	-59	214
HEC47	115	116	1	13.3	0.1			444,837	5,868,854	831	146	-60	107
and	144	145	1	13.7	0.4	0.2	11						
HEC48	90	91	1	13				444,862	5,868,920	813	122	-62	112
and	100	101	1	11.4									
and	102	103	1	12.4									
HEC49	80	81	1	20.9	0.1			444,868	5,868,914	812	110	-60	142
and	95	96	1	12.6									
and	102	104	2	15.5									
HED1	184	185	5	30.6	0.5			444,882	5,868,770	823	300	-60	338
HED2	167	168	1	16.2				444,899	5,868,723	816	190	-65	338

Note. Refer to ASX Announcement dated 7 June 2018 for a tabulation of historic drill hole assay results at 0.3g/t Au and 1.0g/t Au cut-off

Drill hole collar details (holes with no significant gold intervals listed above)

Hole ID	Easting	Northing	RL	Depth (m)	Dip	Azimuth
H8DD008	444,987	5,868,716	790	192	-32	299
H8DD010	444,987	5,868,716	791	149	-10	290
H8DD011	445,035	5,868,924	720	47	-50	285
H8DD016	444,995	5,868,736	785	285.5	-38	297
H8DD021	444,742	5,869,044	762	446.6	-59.5	119
H8DD023	444,725	5,868,294	687	200	-61	140
HEC11	444,884	5,868,812	826	101	-60	315
HEC16	444,891	5,868,765	823	101	-52	54
HEC2	444,885	5,868,872	813	99	-90	0
HEC21	444,909	5,868,830	815	51	-90	0
HEC22	444,925	5,868,807	816	48	-90	0
HEC29	444,977	5,868,992	773	48	-90	0
HEC30	444,979	5,868,951	773	54	-90	0

Hole ID	Easting	Northing	RL	Depth (m)	Dip	Azimuth
HEC31	444,974	5,868,928	774	36	-90	0
HEC32	444,977	5,868,894	770	30	-90	0
HEC34	445,004	5,869,052	740	39	-90	0
HEC36	445,054	5,869,026	732	39	-90	0
HEC37	445,086	5,869,001	723	60	-90	0
HEC41	444,811	5,868,561	798	98	-60	144
HEC43	444,827	5,868,749	807	98	-60	121
HEC46	444,733	5,868,830	798	98	-60	135
HEC50	444,838	5,868,841	832	104	-60	209
HEC6	444,862	5,868,920	813	122	-62	112
HEC7	444,868	5,868,914	812	110	-60	142
HED4	444,663	5,868,707	737	280	-50	85
HED5	444,662	5,868,707	736	600	-50	80

Carawine Resources Limited ACN 611 352 348

14 May 2020

Appendix 2: JORC (2012) Table 1 Report

Section 1 Sampling Techniques and Data
(Criteria in this section apply to all succeeding sections.)

Criteria	JORC Code explanation	Commentary
Sampling techniques	 Nature and quality of sampling (eg cut channels, random chips, or specific specialised industry standard measurement tools appropriate to the minerals under investigation, such as down hole gamma sondes, or handheld XRF instruments, etc). These examples should not be taken as limiting the broad meaning of sampling. Include reference to measures taken to ensure sample representivity and the appropriate calibration of any measurement tools or systems used. Aspects of the determination of mineralisation that are Material to the Public Report. In cases where 'industry standard' work has been done this would be relatively simple (eg 'reverse circulation drilling was used to obtain 1 m samples from which 3 kg was pulverised to produce a 30 g charge for fire assay'). In other cases more explanation may be required, such as where there is coarse gold that has inherent sampling problems. Unusual commodities or mineralisation types (eg submarine nodules) may warrant disclosure of detailed information. 	 H8DD samples are half sawn HQ or NQ diamond core on nominal 1m down hole intervals Magnetic susceptibility readings are routinely made for H8DD holes every metre downhole using a handheld magnetic susceptibility meter. HED holes are half sawn HQ or NQ diamond core and sampled on geological intervals with a nominal maximum 1m downhole sample interval. HEC holes were drilled using a 5 inch RC system, for holes HEC1-10 samples are reported as having been collected by spear (scoop samples) on 1m intervals to collect a nominal 2kg sample. For holes HEC35-51 samples are reported as having been collected from a riffle splitter on 1m intervals to collect a nominal 2kg sample. For holes HEC11-34 sample collection methods are not reported, however it is assumed that subsequent to the initial program (HEC1-10) samples were collected by riffle splitter as per typical methods of the time for follow-up drilling programs.
Drilling techniques	Drill type (eg core, reverse circulation, open-hole hammer, rotary air blast, auger, Bangka, sonic, etc) and details (eg core diameter, triple or standard tube, depth of diamond tails, face-sampling bit or other type, whether core is oriented and if so, by what method, etc).	 H8DD001 is a HQ diameter diamond core drill hole. Subsequent H8DD holes are HQ/NQ diameter diamond core HED and RCD holes are HQ/NQ diameter diamond core. HEC holes were drilled using 5 inch Reverse Circulation (RC) and a face-sampling bit.
Drill sample recovery	 Method of recording and assessing core and chip sample recoveries and results assessed. Measures taken to maximise sample recovery and ensure representative nature of the samples. Whether a relationship exists between sample recovery and grade and whether sample bias may have occurred due to preferential loss/gain of fine/coarse material. 	 Measurements of core recovery have been made. To note is the top ~6m of HED1 which shows poor recovery. The reported assay interval for HED1 is of similar tenor to the nearest HEC (RC) drill hole therefore it is assumed recovery has not had a material effect on reported assay results. Orientation processes are reported from the start of the historic RC drilling program to maximise recovery and representivity of the material drilled. H8DD holes show variable recoveries, with low to moderate recovery more common at shallow depths.



14 May 2020

Criteria	JORC Code explanation	Commentary
		Reported intervals do not contain a material bias related to core/sample recovery. Core loss intervals are reported as 0g/t Au grade
Logging	 Whether core and chip samples have been geologically and geotechnically logged to a level of detail to support appropriate Mineral Resource estimation, mining studies and metallurgical studies. Whether logging is qualitative or quantitative in nature. Core (or costean, channel, etc) photography. The total length and percentage of the relevant intersections logged. 	 H8DD holes have been geologically logged in detail including lithology, alteration, mineralisation and veining, along with geotechnical information collected, and is of sufficient quality and detail for reporting of Exploration Results and to support Mineral Resource estimation. Historic (HED core and HEC RC) holes have been geologically logged to a relatively high detail. Alteration and petrographic examination has been done throughout the drilling programs. Geotechnical information for Historic HED holes is sparsely recorded and is of sufficient quality for reporting of Exploration Results, but would require further work to support Mineral Resource estimation. Core is available for study.
Sub-sampling techniques and sample preparation	 If core, whether cut or sawn and whether quarter, half or all core taken. If non-core, whether riffled, tube sampled, rotary split, etc and whether sampled wet or dry. For all sample types, the nature, quality and appropriateness of the sample preparation technique. Quality control procedures adopted for all sub-sampling stages to maximise representivity of samples. Measures taken to ensure that the sampling is representative of the in situ material collected, including for instance results for field duplicate/second-half sampling. Whether sample sizes are appropriate to the grain size of the material being sampled. 	 H8DD intervals were sampled as sawn half-core. Field duplicates are collected from H8DD holes by sawing a 1m interval into two quarter core samples. Both samples were submitted for preparation and analysis as separate samples H8DD sample weights were typically greater than 2.3 kg H8DD samples were pulverised by a commercial laboratory with greater than 90% passing 75 microns H8DD data are of sufficient quality for reporting of Exploration Results and to support Mineral Resource estimation. HED cores were sampled as sawn half-core. For holes HEC1-10 samples are reported as having been collected by spear (scoop samples) on 1m intervals to collect a nominal 2kg sample. For holes HEC35-51 samples are reported as having been collected from a riffle splitter on 1m intervals to collect a nominal 2kg sample. For holes HEC11-34 sample collection methods are not reported, however it is assumed that subsequent to the initial program (HEC1-10) samples were collected by riffle splitter as per typical methods of the time for follow-up drilling programs. No methods of representivity eg field duplicates, have been reported for HED and HEC holes, however industry standard techniques have been employed therefore it is assumed the data are of sufficient quality for reporting of Exploration Results.
Quality of assay data and laboratory tests	The nature, quality and appropriateness of the assaying and laboratory procedures used and whether the technique is	The assay method for H8DD holes is 50g fire assay with AAS finish for Au, and multi-acid digestion (including hydrofluoric acid) with ICPAES and



14 May 2020

Criteria	JORC Code explanation	Commentary
	 considered partial or total. For geophysical tools, spectrometers, handheld XRF instruments, etc, the parameters used in determining the analysis including instrument make and model, reading times, calibrations factors applied and their derivation, etc. Nature of quality control procedures adopted (eg standards, blanks, duplicates, external laboratory checks) and whether acceptable levels of accuracy (ie lack of bias) and precision have been established. 	 ICPMS finish for Ag, Al, As, Ba, Be, Bi, Ca, Cd, Ce, Co, Cr, Cs, Cu, Fe, Ga, Ge, Hf, In, K, La, Li, Mg, Mn, Mo, Na, Nb, Ni, P, Pb, Rb, Re, S, Sb, Sc, Se, Sn, Sr, Ta, Te, Th, Ti, Tl, U, V, W, Y, Zn, Zr In H8DD holes, standards and blanks were submitted on a nominal 20 sample interval and returned results within expected ranges. Coarse gold has been identified in H8DD002 potentially affecting duplication repeatability. For HEC and HED holes, the assay method is described at AAS for Au, and ICP for Cu, Pb, Zn, As, Mo, Co, Mn and Ba. It is unclear what the digestion method is for these, however it is assumed aqua-regia (for gold) and 4-acid digest (for base metals) has been used. For gold, aqua-regia is a partial digestion method especially with refractory gold, compared with fire assay. Petrological studies report gold in fresh material is not bound within sulphide but rather on the edges of sulphide grains, and therefore would be available for digestion. It is considered that if there is a bias for gold, assays it will be conservative, and therefore are of sufficient quality to be reported as exploration results. For HEC1-10 2 reference standards were analysed per assay batch and returned values within expected ranges. Standard industry practices have been employed in the collection and assaying of samples from the tenement, with modern exploration and assay techniques conducted within a low-risk jurisdiction. Considering these factors along with reported information, the data are assumed to have sufficient quality for the reporting of Exploration Results.
Verification of sampling and assaying	 The verification of significant intersections by either independent or alternative company personnel. The use of twinned holes. Documentation of primary data, data entry procedures, data verification, data storage (physical and electronic) protocols. Discuss any adjustment to assay data. 	 Significant intersections reported are reviewed by senior geological personnel from the Company. RC holes HEC03 and HEC45 were twinned with diamond holes H8DD017 and H8DD018. There is broad correlation between holes at a 0.3g/t Au cut-off, although some variation occurs on an individual metre basis H8DD geological data was captured digitally and stored in an electronic database managed by an independent consultant. Assay data was imported directly into the database without alteration. All HED and HEC data has been reported in technical reports submitted by Companies to the Victorian Government which are now available as open file. Any relevant data quality issues are stated in this report/ No assay data have been adjusted



14 May 2020

Criteria	JORC Code explanation	Commentary
Location of data points	 Accuracy and quality of surveys used to locate drill holes (collar and down-hole surveys), trenches, mine workings and other locations used in Mineral Resource estimation. Specification of the grid system used. Quality and adequacy of topographic control. 	 H8DD holes were located by a licenced surveyor with an accuracy of +/-10cm. The drill holes were surveyed using the MGA94 – Zone 55 national grid H8DD holes were surveyed down hole by multi-shot camera every 30m (nominal). HED and HEC holes have been located to a local grid, where still available in the field these have been confirmed to +/- 5m accuracy. RL is projected to a government surface DEM. Coordinates reported are MGA Zone 55. HED diamond holes have been surveyed down hole by single shot camera every 30m (nominal). Location data is considered to be of sufficient quality for reporting of Exploration Results.
Data spacing and distribution	 Data spacing for reporting of Exploration Results. Whether the data spacing and distribution is sufficient to establish the degree of geological and grade continuity appropriate for the Mineral Resource and Ore Reserve estimation procedure(s) and classifications applied. Whether sample compositing has been applied. 	 See figures in body of announcement for drill hole distribution. Samples have not been composited.
Orientation of data in relation to geological structure	 Whether the orientation of sampling achieves unbiased sampling of possible structures and the extent to which this is known, considering the deposit type. If the relationship between the drilling orientation and the orientation of key mineralised structures is considered to have introduced a sampling bias, this should be assessed and reported if material. 	 At Hill 800 mineralisation is interpreted to trend 50deg, with a 50deg, dip to the west. However, it should be noted that several alternative interpretations are supported by the dataset. Further work is aimed at confirming the interpreted mineralisation orientation and extents. H8DD001, H8DD007, H8DD015, H8DD017, H8DD018, H8DD020 and H8DD022 results are interpreted to approximate true mineralised widths. H8DD002, H8DD003, H8DD004, H8DD005, H8DD006, H8DD009 H8DD011A, H8DD012, H8DD013, H8DD014, H8DD015 and H8DD019 are interpreted to intersect the mineralisation at between approximately 45 and 60 degrees. Down-hole widths may not represent true widths. HEC and HED holes, due to limitations of the drilling rig used and topography holes drilled either vertically, or angled towards the northwest, have been drilled oblique and at a low angle to the main mineralised direction. These intersections do not reflect true widths.
Sample security	The measures taken to ensure sample security.	 For HEC and HED holes, measures regarding sample security have not been reported, this is not considered a high risk given Project location. For H8DD holes, all core is stored in a Carawine locked facility.



14 May 2020

Criteria	JORC Code explanation	Commentary
Audits or reviews	The results of any audits or reviews of sampling techniques and data.	 Historic data for the Jamieson Project and Hill 800 prospect has been reviewed by an Independent Geologist, results of which are included in Carawine's Initial Public Offer (IPO) Prospectus. No external audits of data from the current drilling program have been completed and are not considered necessary at this stage.

Section 2 Reporting of Exploration Results

(Criteria listed in the preceding section also apply to this section.)

	riteria listed in the preceding section also apply to this section.)		
Criteria	Statement	Commentary	
Mineral tenement and land tenure status	 Type, reference name/number, location and ownership including agreements or material issues with third parties such as joint ventures, partnerships, overriding royalties, native title interests, historical sites, wilderness or national park and environmental settings. The security of the tenure held at the time of reporting along with any known impediments to obtaining a licence to operate in the area. 	 Exploration Licence (EL) 5523 is 20km east of the township of Jamieson in Central Victoria, Australia. It was granted on 1 October 2015, is due to expire on 30 September 2020, and is held 100% by Carawine Resources. There are no known impediments to obtaining a licence to operate in the area. 	
Exploration done by other parties	Acknowledgment and appraisal of exploration by other parties.	All information except for H8DD hole results and interpretations in the announcement is based entirely on work conducted by previous explorers, as detailed in the announcement.	
Geology	Deposit type, geological setting and style of mineralisation.	 The Project is hosted in strongly altered andesitic, dacite, and rhyodacite volcanic rocks of the Cambrian Barkly River Formation. Alteration at Hill 800 comprises a zone of silica-sericite-pyrite extending NE-SW for about 600m to maximum width of about 110m on the crest of Hill 800. An outer halo of sericite alteration grades into distal chlorite-sericite (propylitic) alteration. PIMA studies define a paragonite core associated with the silica-pyrite-gold mineralisation grading into an outer halo dominated by sericite. 	
Drill hole Information	A summary of all information material to the understanding of the exploration results including a tabulation of the following information for all Material drill holes: easting and northing of the drill hole collar elevation or RL (Reduced Level – elevation above sea level in metres) of the drill hole collar dip and azimuth of the hole down hole length and interception depth hole length.	See body of the announcement for details.	

www.carawine.com.au



14 May 2020

Criteria	Statement	Commentary
	If the exclusion of this information is justified on the basis that the information is not Material and this exclusion does not detract from the understanding of the report, the Competent Person should clearly explain why this is the case.	
Data aggregation methods	 In reporting Exploration Results, weighting averaging techniques, maximum and/or minimum grade truncations (eg cutting of high grades) and cut-off grades are usually Material and should be stated. Where aggregate intercepts incorporate short lengths of high grade results and longer lengths of low grade results, the procedure used for such aggregation should be stated and some typical examples of such aggregations should be shown in detail. The assumptions used for any reporting of metal equivalent values should be clearly stated. 	Criteria for reporting weighted intervals are included with relevant tables
Relationship between mineralisation widths and intercept lengths	 These relationships are particularly important in the reporting of Exploration Results. If the geometry of the mineralisation with respect to the drill hole angle is known, its nature should be reported. If it is not known and only the down hole lengths are reported, there should be a clear statement to this effect (eg 'down hole length, true width not known'). 	H8DD holes were drilled with modified drill rigs enabling holes to be drilled perpendicular to the interpreted mineralisation dip and strike where possible. The reported intercepts from drill holes H8DD002, H8DD003, H8DD004, H8DD005, H8DD006, H8DD009 H8DD011A, H8DD012, H8DD013, H8DD014 and H8DD019 are considered greater than the true widths based on the current interpretation. The HED and HEC historic holes have been drilled oblique and at a low angle to the interpreted mineralisation, and therefore are unlikely to represent true widths. Plan and long-section diagrams, along with full collar and hole orientation information is included in the announcement.
Diagrams	Appropriate maps and sections (with scales) and tabulations of intercepts should be included for any significant discovery being reported These should include, but not be limited to a plan view of drill hole collar locations and appropriate sectional views.	 See body of announcement for plan and section views and tabulations of significant assay intervals. Diagrams have been included in the body of the report where relevant and material to the reader's understanding of the results in regard to the context in which they have been reported.
Balanced reporting	Where comprehensive reporting of all Exploration Results is not practicable, representative reporting of both low and high grades and/or widths should be practiced to avoid misleading reporting of Exploration Results.	All information considered material to the reader's understanding of the Exploration Results has been reported.
Other substantive exploration data	Other exploration data, if meaningful and material, should be reported including (but not limited to): geological observations; geophysical survey results; geochemical survey results; bulk	Geophysical survey results referred to in the body of the announcement show relative magnetic "intensity" which is influenced by how magnetic a unit is in relation to surrounding units, and distance from surface.



14 May 2020

Criteria	Statement	Commentary
	samples – size and method of treatment; metallurgical test results; bulk density, groundwater, geotechnical and rock characteristics; potential deleterious or contaminating substances.	 The 3D inversions referred to in the announcement are Geosoft VOXI inversions of the survey data. Input was the survey data (database) of Total Magnetic Intensity (TMI), Digital Elevation Model (DEM) and TMI sensor elevation. The output resolution for each VOXI inversion was 50 x 50 x 25m cells. Inversions were centred over the Rhyolite Creek area and other over the Hill 800 area; these outputs had an overlap of approximately 2.2 km. Following the inversions, these voxels were merged in Geosoft to produce and inversion of the Project. 2D transect models (where indicated) were created using Potent software, with localised bodies modelled utilising multiple transects/line directions over each target to constrain source dimensions/geometry. Seed model positions and magnetic susceptibility levels were obtained via the 3D inversion outcomes and further refined with the 2D model fitting process. Model fitting was performed using a combination of TMI, TMI1VD and Analytic Signal to further constrain anomaly wavelengths / signatures with tabular, cylindrical and ellipsoidal model shapes. 3D inversion and 2D anomaly models are based on predictions ("models") of the responses of magnetic bodies which closely match the data observed from the survey, using industry standard methods and both measured and assumed input parameters. A degree of uncertainty is therefore associated with these models. Geochemical and alteration models and schematic diagrams referred to in the announcement are based on industry knowledge and observations collated from other similar or targeted mineral systems and comparisons of these with observed data from drill holes. Statements including "potential," "relative," "schematic" and other such phrases have been used in the announcement to reflect the uncertainty associated with these comparisons, as is standard at the exploration stage of this project. All other information considered material to the reader's understanding of the Explor
Further work	 The nature and scale of planned further work (eg tests for lateral extensions or depth extensions or large-scale step-out drilling). Diagrams clearly highlighting the areas of possible extensions, including the main geological interpretations and future drilling 	Further work is described in the body of the announcement.
	areas, provided this information is not commercially sensitive.	